J. Plant Develop. 17 (2010): 127-137

# ECOLOGICAL STATUS AND IMPACT OF DISTURBANCE IN AN ALPINE PASTURE OF GARHWAL HIMALAYA, INDIA

MANOJ DHAULAKHANDI<sup>1</sup>, GOVIND S. RAJWAR<sup>1</sup>, MUNESH KUMAR<sup>2</sup>

Abstract: The alpine area in Garhwal Himalaya is highly fragile and is known for its beautiful flora and fauna. The study area was located just below the Gangotri glacier which is the origin of Bhagirathi, a holy river of India. Pilgrimage, tourism, adventure activities and mules are the factors responsible for causing disturbance in this area. There is a remarkable variation in the values of diversity, species richness, dominance, density IVI and biomass production at Bhojbasa Protected (BP) and Bhojbasa Disturbed (BD) sites. The value of liveshoot biomass was highest in August (444 g m<sup>-2</sup> on BP and 80 g m<sup>-2</sup> on BD sites). Belowground biomass was also recorded highest for BP site and lowest for BD site. The ANP value at BP site was 363 g m<sup>-2</sup> y<sup>-1</sup> and 26 g m<sup>-2</sup> y<sup>-1</sup> at BD site. This area has shown decrease in diversity and productivity, and heavy soil erosion that indicate the consequence of increasing human activities due to pilgrimage, tourism and camping and frequent movement of mules carrying goods. Therefore, this area requires strict measures for biodiversity

Key words: alpine pasture, biomass, primary productivity, compartmental transfer

conservation and disaster mitigation.

#### Introduction

Phytosociological studies incorporate mainly the description of plant composition, floristic communities and the functional aspects. Plants in nature occur in repeating groups of associated plants called communities. The structure of a community is determined mainly by the dominating plant species and not by other characteristics [ODUM, 1971]. The increase in diversity of species in a community shows that the adaptational potential is greater to changing condition of an environment.

The alpine pastures of the Himalaya located above treeline (timberline) are regarded as herbaceous formation governed by many climatic factors [BILLINGS, 1973]. The structure and functioning of the vegetation of any area is affected by the interaction of various factors. The climate and biotic conditions have a remarkable effect on live, standing dead and litter biomass [SIMS and SINGH, 1978a], [MC NAUGHTON, 1985]. Biomass is regarded as the total dry weight of vegetation at any time for a unit area in an ecosystem.

Himalayan alpine vegetation regarding biomass, productivity, conservation, structure, phenology, phytosociology has been studied by Sundriyal & al. (1987), Joshi & al. (1988), Ram & al. (1989), Sundriyal (1992), Rajwar & Dhaulakhandi (1994), Dhaulakhandi & al. (2000), Kala & al. (2002), Kala (2004) and others during last two decades.

<sup>&</sup>lt;sup>1</sup> Department of Botany, Govt. Post Graduate College, Rishikesh 249201, Uttarakhand, India (email: rajwargs@hotmail.com)

<sup>&</sup>lt;sup>2</sup> Department of Forestry, HNB Garhwal University, Srinagar, Garhwal 246174, Uttarakhand, India

#### Material and methods

### Study area

Two study sites, one protected and other disturbed, were selected at Bhojbasa located four km. down Gangotri glacier in Uttarkashi district of Garhwal Himalaya at an altitude of 3800 m. Protected site was fenced by barbed wire to inhibit any kind of disturbance. The BD site showed disturbance by grazing and trampling by mules used in the transport system and by local people and tourists.

## Phytosociology

Data on climate were collected from the Observatory of National Institute of Hydrology, Roorkee at Bhojbasa. Phytosociological analysis was done using 50 x 50 cm quadrats during July and August. On each sampling date 10 randomly placed quadrats were laid down. Basal cover was quantified by selecting ten stems of different sizes for each species. The basal cover was calculated by the method described by Misra (1968).

# Plant biomass

Aboveground plant biomass was collected through randomly placed 50 x 50 cm quadrats by harvesting them at ground level. Sampling was done in the concluding week of each month from May to October. Belowground biomass was taken from 3 soil monoliths ( $25 \times 25 \times 30$  cm depth). The aboveground plants were separated into live shoot, dead shoot and litter, and weighed separately. Belowground monoliths were washed carefully and dried completely at 80°C until constant weight.

## *Net primary productivity*

Aboveground net primary production (ANP) was determined as the sum of positive changes in biomass in successive months plus mortality [SINGH & YADAVA, 1974]. Belowground primary production (BNP) was estimated as the sum of positive increments in belowground biomass (DAHLMAN & KUCERA, 1965). In the present study, the production estimation was made by summing up positive changes in live biomass and mortality [SINGH *et al.*, 1975].

#### *Compartmental transfer*

The net accumulation and disappearance rates were calculated following the methods given by Singh & Yadava (1974) and Sims and Singh (1978a, b). System transfer function is the quantity by which the system block multiplies the input to generate the output [Golley, 1965].

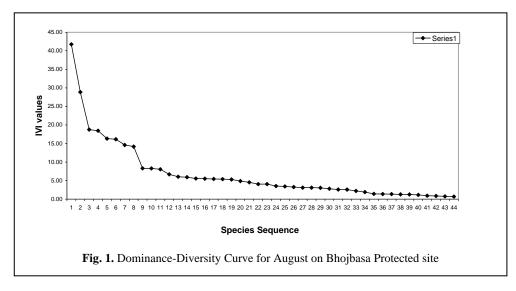
## Accumulation and disappearance rates

Net accumulation and disappearance rates were calculated only for the six month period. The rates were calculated following Singh & Yadava (1974); Sims & Singh (1978 b).

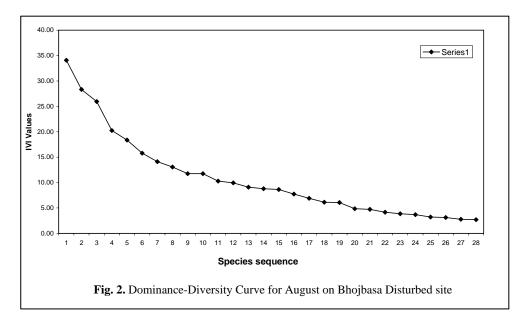
#### Results

#### *Phytosociological analysis*

In the month of August grasses dominated the BP site. Among most dominant four species, *Calamogrostis decora* had the highest importance value index (IVI) of 41.74, followed by *Trisetum clarkei* (28.87), *Stipa roylei* (18.77) and *Poa phagophilla* (18.46). *Potentilla argyrophylla* was dominant among non-graminoids with an IVI of 16.33. The least dominant species was *Astragalus chlorostachys* (Fig. 1).

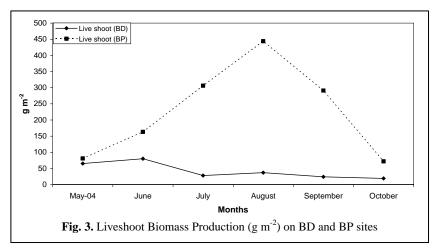


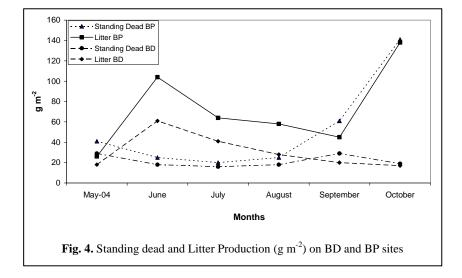
On BD site, in the month of August *Sibbaldia parviflora* and *Geranium pratense* were recorded as dominant and co-dominant species with IVI values of 34.08 and 28.33 respectively, and with a density of 8.15 and 10.8 plants m<sup>-2</sup> respectively. Dominant six herb species were non-graminoids, while *Trisetum clarkei* was dominant species among grasses. A total of 28 species was recorded on this site. Total density value was 121.6 plants m<sup>-2</sup> and total basal cover (TBC) amounted 3.26 cm<sup>2</sup> m<sup>-2</sup> (Fig. 2). Table 1 depicts comparative data on number of species, density and total basal cover for both the sites.



## **Biomass**

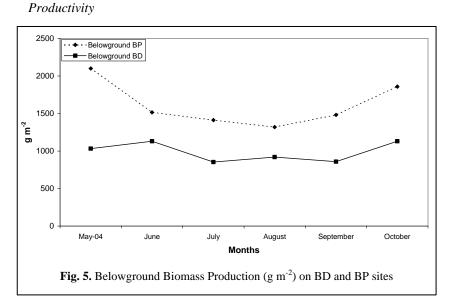
On protected site, the maximum liveshoot biomass was recorded in August (444 g m<sup>-2</sup>) (Fig. 3) and the maximum belowground biomass was observed in May (2101 g m<sup>-2</sup>) and thereafter, it showed a decreasing trend until August showing least value and then started increasing (Fig. 5). Highest litterfall and standing dead biomass were recorded in October, which have been caused by severe cold (Fig. 4). The liveshoot biomass showed a positive correlationship with temperature and rainfall (r = +0.7198 and +0.4144 respectively).

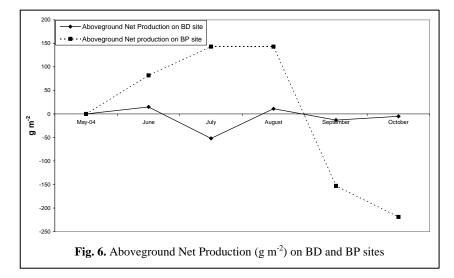




On disturbed site at Bhojbasa the liveshoot biomass decreased continuously from June (80 g m<sup>-2</sup>) to October (19 g m<sup>-2</sup>) (Fig. 3). July and August constituted favourable period for the vegetative growth of plants due to favourable conditions of temperature and moisture on this site but the biotic disturbance caused the least production of biomass.

Lowest values for liveshoot, standing dead and litterfall were observed in the month of October (Fig. 3 & 4). Maximum belowground biomass was recorded in October (1160 g m<sup>-2</sup>) and a decreasing pattern was observed in belowground biomass from May onwards. A positive correlationship was found between mean temperature with liveshoot, standing dead and litter (r = + 0.2041, + 0.4819 and + 0.4658 respectively). Standing dead and litter showed positive correlationship with rainfall (r = + 0.7280 and + 0.0199 respectively).

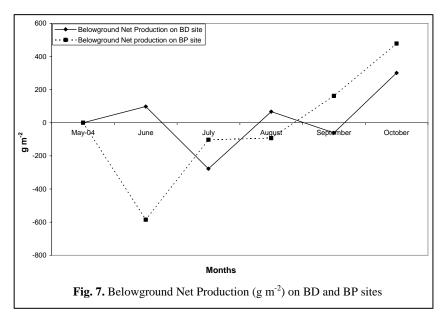




On Bhojbasa protected site aboveground net production (ANP) was 368 g m<sup>-2</sup>. Positive values were observed consecutively for three months from June to August.

Maximum value was recorded in July (Fig. 6). On Bhojbasa disturbed site annual net aboveground production was 26 g m<sup>-2</sup>, while highest value was observed as 15 g m<sup>-2</sup> in June.

On Bhojbasa protected and Bhojbasa disturbed sites the values of belowground net production were 640 and 466 g  $m^{-2}$  respectively (Fig. 7).The TNP is the sum of aboveground and belowground net production (Figs. 8 to 9).



 Tab. 1. Comparison of different parameters of Bhojbasa Protected (BP) and Bhojbasa

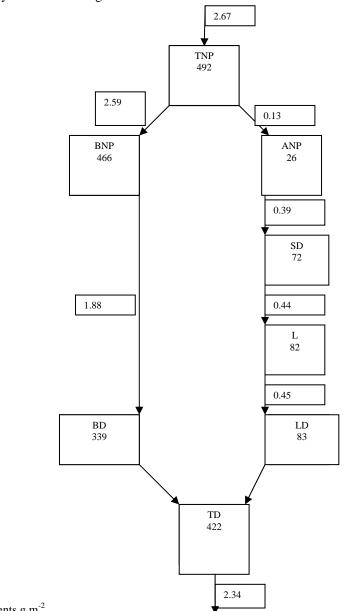
 Disturbed (BD) sites at Bhojbasa

Months	No. of species		Total density (plants m <sup>-2</sup> )		Total basal cover (cm <sup>2</sup> m <sup>-2</sup> )	
	BP	BD	BP	BD	BP	BD
May	17	7	206.4	56.7	3.21	0.96
June	28	17	316.9	6.5	4.61	1.11
July	36	21	456.5	72.1	6.29	1.23
August	44	28	358.0	121.6	7.65	3.26
September	26	18	293.7	83.3	5.32	2.0
October	13	9	131.1	46.3	2.79	1.56

Tab. 2. System Transfer Functions on BP and BD sites

System transfer	BP	BD
TNP-ANP	0.365	0.053
TNP- BNP	0.635	0.947
ANP-SD	0.024	2.690
SD-L –	0.735	1.139
ANP-L	0.735	3.150
L-LD	0.606	1.012
BNP-BD	0.122	0.727
TNP-TD	0.941	0.858

The Figs. 8 and 9 show a balanced ecological status. The input rate in BP was 5.6 g m<sup>-2</sup> d<sup>-1</sup> and the rate of disappearance was 5.27 g m<sup>-2</sup> d<sup>-1</sup>. The values for BD sites (Fig. 9) showed input value 2.67 and 2.34 g m<sup>-2</sup> d<sup>-1</sup>. The values are comparatively showed low production and accumulation rates than BP site. The system transfer functions for the present study sites have been given in Tab. 2.



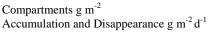
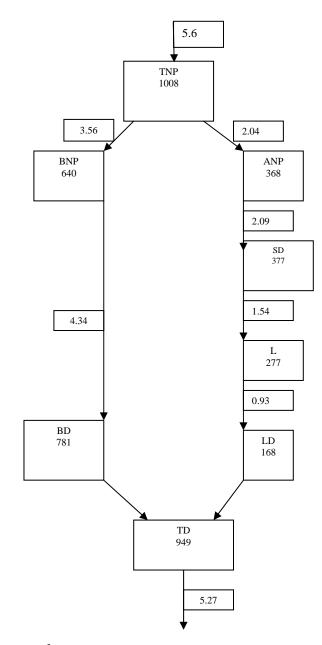


Fig. 8. Net primary production, accumulation and disappearance rates on BD site for 180 days



ECOLOGICAL STATUS AND IMPACT OF DISTURBANCE IN AN ALPINE PASTURE OF ...

Compartments g m<sup>-2</sup> Accumulation and Disappearance g m<sup>-2</sup> d<sup>-1</sup> **Fig. 9.** Net primary production, accumulation and disappearance rates onBP site for 180 days

## **Discussion and conclusion**

Plant growth in alpine region starts with onset of summer and snow melting. The growth activity increases with increase in temperature and moisture. Grazing affects the frequency and density of species [SUNDRIYAL et al., 1987, 1992; SUNDRIYAL et al., 1988]. It has been reported that the values of belowground and aboveground biomass also varied with grazing activity. It reduced the green cover over the ground and synthesized low carbohydrate which ultimately assimilated in the belowground parts.

In Bhojbasa on both BP and BD sites a sharp distinction was observed in values of total density and total basal cover. In the month of July and August, on BP site total density values were 456.45 and 358.05 plants m<sup>-2</sup> respectively, while on BD site these values were 72.1 and 121.6 plants m<sup>-2</sup> respectively. Similar pattern was observed for TBC on BP site with the values of 6.3 and 7.6 cm<sup>2</sup> m<sup>-2</sup> in July and August respectively, while on BD site these values were these values were 1.22 (July) and 3.26 cm<sup>2</sup> m<sup>-2</sup> (August) (Tab. 1).

The structure of biomass of an ecosystem is mainly controlled by climatic conditions and edaphic characteristics, which are closely related to phenology and floristic diversity. The uniformity in increase in biomass showed the favourable conditions of climate from May to August in Bhojbasa disturbed site. During rainy season the biomass was observed less in comparison to the summer season. This season should have shown higher biomass because of favourable growth, but the frequent and unrestricted grazing by animals caused a decrease in these values. At the same time during the rainy season the tourism and pilgrimage activities were at its lowest. In the month of October sharp decline in biomass was recorded due to severe cold in the high altitudes.

On protected site the biomass increased with increasing precipitation. Biomass was highest in August and the total density in July. A sharp decline in temperature after September caused senescence in vegetative parts causing sharp decline in biomass production and number of species. On disturbed site May-June was peak period for herbaceous growth. Due to low pilgrimage and tourism activities in this period the production was low in July and August. Root biomass decreased significantly in grazed site, similar findings were recorded by Vickery (1972) and Weilgolaski (1976).

Billings & *al.* (1977) have reported that roots of tundra plants grow at low temperature below 5°C and can resume active elongation even after being temporarily frozen. However biomass accumulation in belowground component could be due to retranslocation of organic matter and nutrients from shoot and the accumulation of dead root. Billings (1973) found that several major graminoids of tundra continue primary root elongation throughout the growing season. As the food storage is a prime function of underground part, it seems that high root–shoot ratios are needed just to maintain enough carbohydrate for the early spring shoot growth [BILLINGS, 1973].

On the Bhojbasa disturbed site the peak values were observed in the months of June and July because in late June or early July the pilgrimage and tourism pressure reduced and the animals were free to graze randomly.

Accumulation is the rate of production of dry matter and its transfer through various compartments. Ultimate disappearance from the system for different plots is shown in Figs. 8 to 9. Net rate of accumulation of organic matter in different compartments of the block diagrams was calculated by dividing the production value by the number of days (for present study the days were 180).

A limited amount of dry matter remains after annual cycle which may be required simply to buffer the effect of year to year fluctuations in the environment [RAM &

al., 1988]. The situation is differing from the successional tropical grassland where there is accumulation of surplus organic matter which could result in the advancement of the seral grassland to woodland conditions [GUPTA & SINGH, 1982b].

System transfer function is the quantity by which the system block multiplies the input to generate the output and reflected the orientation of the functioning of an ecosystem in space and time [SIMS & SINGH, 1971c].

# Acknowledgement

Authors are thankful to the Department of Science and Technology (DST), New Delhi for providing financial support.

# References

- BILLINGS W. D. 1973. Arctic and alpine vegetation: Similarities, differences and susceptibility to disturbances. *Bioscience*, 23, 697-704.
- BILLINGS W. D., PETERSON K. M., SHAVERAND G. R. & TRENT A. W. 1977. Root growth, respiration and carbon-di-oxide evolution in an Arctic Tundra Soil. Arctic and Alpine Research, 3: 277-289.
- DAHLMAN R. C. & Kucera. C. L. 1965. Root productivity and turnover in native prairie. *Ecology*, 46: 84-89.
- DHAULAKHANDI M., RAJWAR G. S. & KUMAR P. 2000. Primary productivity and system transfer functions in an alpine grassland of Western Garhwal Himalaya. *Tropical Ecology*, 41: 91-101.
- GOLLEY G. B. 1965. Structure and function of an old-field broomsedge community. *Ecological Monographs*, 35: 113-137.
- GUPTAM S. R. & J. S. SINGH. 1982. Influence of floristic composition on the net primary production and dry matter turnover in a tropical grassland. *Australian Journal of Ecology*, 7: 363-374.
- JOSHI S. P., RAIZADA A. & SRIVASTAVA M. M. 1988. Net primary productivity of a high altitude grassland in Garhwal Himalaya. *Tropical Ecology*, 15: 15-20.
- KALA C. P. 2004. Pastoralism, plant conservation and conflicts on proliferation of Himalayan knotweed in high altitude protected areas of the Western Himalaya, India, *Biodiversity and Conservation*, 13: 985-995.
- KALA C. P., SINGH S. K. & RAWAT G. S. 2002. Effect of sheep and goat grazing on the species diversity in the alpine meadows of Western Himalaya. *The Environmentalist*, 22: 183-189.
- MC NAUGHTON S. J. 1985. Ecology of a grazing ecosystem: The Serengeti. Ecological Monograph, 55: 259-294.
- 11. MISRA R. 1968. Ecology Work Book. Oxford and IBH Publishing Co., New Delhi. 244 pp.
- 12. ODUM E.P. 1971. Fundamentals of Ecology, 3rd edition. W. B. Saunders Co. Philadelphia. 574 pp.
- RAJWAR G. S. & DHAULAKHANDI M. 1994. Ecological studies in an alpine pasture of Bhagirathi Valley in Garhwal Himalaya, In: Pangtey Y. P. S. and Rawal R. S. (eds.). *High Altitudes of Himalaya*. Gyanodaya Prakashan, Nainital: 203-208.
- RAM J., SINGH S. P. & SINGH J. S. 1988. Community level phenology of grassland above treeline in Central Himalaya. Arctic and Alpine Research, 20: 325-332.
- RAM J., SINGH S. P. & SINGH J. S. 1989. Plant biomass, species diversity and net primary production in a Central Himalayan high altitude grassland. *Journal of Ecology*, 77: 456-468.
- SIMS P. L. & SINGH J. S. 1978a. The structure and function of ten Western North American grasslands, III. Net primary production, turn over and efficiencies of energy capturer and water use. *Journal of Ecology*, 66: 573-597.
- 17. SIMS P. L. & SINGH J. S. 978b. The structure and function of ten western North American grasslands, II, Intra-seasonal dynamics in primary producer compartments. *Journal of Ecology*, **66**: 547-572.
- SIMS P. L. & SINGH J. S. 1978b. The structure and function of ten Western North American grasslands, IV. Compartmental transfers and system transfer functions. *Journal of Ecology*, 66: 983-1009.
- SINGH J. S. & YADAV P. S. 1974. Seasonal variation in composition, plant biomass, and net primary productivity of a tropical grassland at Kurukshetra, India. *Ecological Monographs*, 44: 351-376.

- 20. SINGH J. S., LAUENROTH W. K. & STEINHORST R. K. 1975. Review and assessment of various techniques for estimating net aerial primary production in grassland from harvest data. Botanical Review, 41: 181-232.
- 21. SUNDRIYAL R. C. 1992. Structure, productivity and energy flow in an alpine grassland in the Garhwal Himalaya, Journal of Vegetation Science, 3: 15-20.
- SUNDRIYAL R. C., JOSHI A. P. & Dhasmana R. 1987. Phenology of high altitude plants at Tungnath in 22. the Garhwal Himalaya. Tropical Ecology, 28: 289-299.
- 23. SUNDRIYAL R. C., JOSHI A. P. & GUPTA S. K. 1988. Effect of free grazing on population distribution of primary producers compartment in an alpine ecosystem, *Bangladesh Journal of Botany*, **17**: 13-18. VICKERY P.J: 1972. Grazing and net primary production of a temperate grassland, *Journal of Applied*
- 24. Ecology, 9: 307-314.
- WIEGOLSAKI F. E. 1976. The effect of herbage intake by sheep on primary production, ratios top root and 25. dead live aboveground parts (Hardangervidda, Norway). Pol. Ecological Studies, 2: 67-76.